

Conservation Resource Alliance

1968-2018

Copyright Mark Lindsay

People

Money

Good Science





\$2-5 million/yr

River Care

Restoring Stream Connectivity and Habitat in Michigan's **Upper Great Lakes**

2019-2021 River Care™ Projects

Carp Lake River Watershed

- 1. Carp Lake River/Gill Rd road/stream crossing improvement 2. Carp Lake River/Munger Rd road/stream crossing improvement
- 3. Carp Lake River/Reed Rd road/stream crossing improvement

Maple River Watershed

- 4. Van Creek /Bike Trails road/stream crossing improvement
- 5. Cold Creek/Ely Rd road/stream crossing improvement
- 6. E. Branch Maple River/Douglas Lake Rd road/stream crossing improvement
- 7. E. Branch Maple River/Robinson Rd road/stream crossing improvement
- 8. Lake Kathleen/Woodland Rd/Two-Track post dam restoration & monitoring

Jordan River Watershed

9. Chestonia Bridge post-restoration streambank stabilization and instream habitat improvements *Prioritize next improvement sites

Boyne River Watershed

*Prioritize next improvement sites

Boardman River Watershed

- 10. Sabin Pond post dam restoration & monitoring
- 11. Boardman Pond post dam restoration & monitoring
- 12. Streambank stabilization and instream habitat improvement *Boardman River streambank erosion and road/stream crossing inventory *Boardman River Redd Survey

Platte River Watershed

- 13. Tributary to the North Branch of the Platte River/Skinner Rd road/stream crossing improvement
- 14. North Branch of the Platte River/Dymond Rd road/stream crossing improvement
- 15. Little Platte Lake Creek/Saffron Rd road/stream crossing improvement
- 16. Upper Platte River streambank erosion and instream habitat improvements
- 17. Kinney Creek/N. Carmean Rd road/stream crossing improvement

Bestie River Watershed

- 18. Mason Creek/E. Duck Lake Rd road/stream crossing improvement
- 19. Betsie River floodplain improvements

Manistee River Watershed

20. Soper Creek Trout Farm post-restoration & monitoring 21. Hinton Creek/51/2 road/stream crossing improvement *Manistee River Tributary streambank erosion and road/stream crossing inventory

Bear Creek Watershed

22. Bear Creek streambank stabilization and instream habitat improvements

Pine River Watershed

23. Silver Creek/Pine River streambank stabilization and instream habitat improvements

Little Manistee Watershed

- 24. Little Manistee River streambank stabilization and instream habitat improvements
- 25. Syers Lake dam removal *Little Manistee River streambank erosion inventory

Conservation Resource Alliance

Mackinaw City

Boyne River

Jordan River

Carn River

Big Sable Watershed

26. Phase III Big Sable River streambank stabilization and instream habitat improvements

Pere Marguette Watershed

- 27. PM railroad streambank stabilization
- 28. Streambank stabilization and instream habitat improvements
- 29. Blood Creek/72nd road/stream crossing improvement
- 30. Blood Creek/Broadway St road/stream crossing improvement
- 31. Pere Marquette River unnamed tributary/Mac Rd road/stream crossing improvement
- 32. Scottville Riverside Park streambank stabilization
- 33. Nichols Lake fish habitat project

Lincoln River Watershed

*Lincoln River Watershed road/stream crossing inventory



Suttons Bay

Elk Rapids Chain of Lakes Traverse City 13 11 10

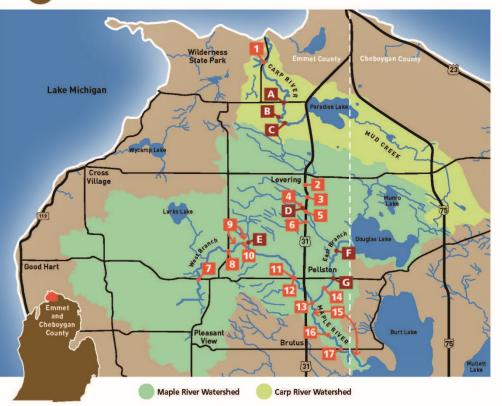
Boardman River

Platte River 19 **Manistee Rive**

- Manistee Cadillad
- ittle Manistee River 25 24 **Big Sable** ine River lincoln
- 32 Pere Marquette Baldwin

Bear Creek 22

CONSERVATION RESOURCE ALLIANCE



River Care[™] on the Maple & Carp Lake Rivers

Completed Projects

1. Carp Lake River & Oliver Rd Timber Bridge

2. Tributary to Arnott Lake & US 31 Culvert Replacement (MDOT)

- 3. Tributary to Lancaster Creek & US 31 Culvert Replacement (MDOT)
- 4. Van Creek & Reed Rd Crossing Replacement
- 5. Van Creek & US 31 Culvert Replacement (MDOT)
- 6. Tributary to Van Creek & US 31 Culvert Replacement (MDOT)
- 7. West Branch & Robinson Rd Culvert Replacement and Streambank Stabilization
- 8. West Branch & Pleasant View Rd Timber Bridge
- 9. Instream Habitat Pleasant View Rd to Ely Bridge Rd
- 10. West Branch & Ely Bridge Rd Timber Bridge
- 11. Instream Habitat
- 12. West Branch & Robinson Rd Timber Bridge

- 13. Lake Kathleen Dam Removal Maple River & Woodland Rd Timber Bridge 14. East Branch & Private Two-Track Crossing Replacement
- 15. Instream Habitat Woodland Rd to State Access South of Brutus Rd
- 16. Maple River & Maple River Rd Culvert Replacement (Emmet Co.)
- 17. Maple River & Brutus Rd Timber Bridge

Future Needs

- A. Carp Lake River/Gill Rd road/stream crossing restoration
- B. Carp Lake River/Munger Rd road/stream crossing restoration
- C. Carp Lake River/Reed Rd road/stream crossing restoration
- D. Van Creek /Bike Trails road/stream crossing restoration
- E. Cold Creek/Ely Rd road/stream crossing restoration
- F. E. Branch Maple River/Douglas Lk Rd road/stream crossing restoration
- G. E. Branch Maple River /Robinson Rd road/stream crossing restoration





Two-Track Crossing

Dam Removal & River Restoration

> Woodland Road Crossing

Serie







Free Span the Maple



Brook Trout on Lower Maple R. – West Branch has the 2nd highest abundance among Northern MI streams

Tributary – Cheboygan River Watershed High Quality Coldwater System **Abundant Brook Trout** Natural Reproduction 48 Miles of Habitat Currently Blocked by Dam Michigan Monkey Flower (outside project limits) Hungerford's Crawling Water Beetle (to be relocated)

Dam Removal Will Restore 7,000 feet of historic stream channel













Free Span the Maple

Abrams Foundation Baiardi Family Foundation **Bay Harbor Foundation** Challenge Chapter of Trout Unlimited The Conservation Alliance Conservation Resource Alliance – River Care[™] DTE Energy Foundation Emmet County Road Commission Federation of Fly Fishers & Great Lakes Council FishAmerica Foundation Frey Foundation Harry A. & Margaret D. Towsley Foundation Henry E. & Consuelo S. Wenger Foundation The Holton Family The James Family Charitable Foundation Kalamazoo Valley Chapter of TU

Krenn Bridge Company Little Traverse Bay Bands of Odawa Indians Michigan DNR Michigan Fly Fishing Club Miller Van Winkle Chapter of TU National Fish and Wildlife Foundation – Sustain Our Great Lakes Offield Family Foundation Oleson Foundation Patagonia Pat & Gill Clements Foundation Petoskey-Harbor Springs Area Community Foundation Scientific Anglers U.S. Department of Agriculture – Conservation Innovation Grant and Farm Bill RCPP U.S. Fish & Wildlife Service

Thank You to our Funders!




Free Span the Maple Initiative



GLBFHP - \$300K Other FWS Programs - \$1.3 Million

CONSERVATION RESOURCE ALLIANCE



River Care[™] on the Maple & Carp Lake Rivers

Completed Projects

1. Carp Lake River & Oliver Rd Timber Bridge

2. Tributary to Arnott Lake & US 31 Culvert Replacement (MDOT)

- 3. Tributary to Lancaster Creek & US 31 Culvert Replacement (MDOT)
- 4. Van Creek & Reed Rd Crossing Replacement
- 5. Van Creek & US 31 Culvert Replacement (MDOT)
- 6. Tributary to Van Creek & US 31 Culvert Replacement (MDOT)
- 7. West Branch & Robinson Rd Culvert Replacement and Streambank Stabilization
- 8. West Branch & Pleasant View Rd Timber Bridge
- 9. Instream Habitat Pleasant View Rd to Ely Bridge Rd
- 10. West Branch & Ely Bridge Rd Timber Bridge
- 11. Instream Habitat
- 12. West Branch & Robinson Rd Timber Bridge

- 13. Lake Kathleen Dam Removal Maple River & Woodland Rd Timber Bridge 14. East Branch & Private Two-Track Crossing Replacement
- 15. Instream Habitat Woodland Rd to State Access South of Brutus Rd
- 16. Maple River & Maple River Rd Culvert Replacement (Emmet Co.)
- 17. Maple River & Brutus Rd Timber Bridge

Future Needs

- A. Carp Lake River/Gill Rd road/stream crossing restoration
- B. Carp Lake River/Munger Rd road/stream crossing restoration
- C. Carp Lake River/Reed Rd road/stream crossing restoration
- D. Van Creek /Bike Trails road/stream crossing restoration
- E. Cold Creek/Ely Rd road/stream crossing restoration
- F. E. Branch Maple River/Douglas Lk Rd road/stream crossing restoration
- G. E. Branch Maple River /Robinson Rd road/stream crossing restoration

The Partnership Program is Unique

Inventory Engineering Monitoring Dams Road Crossings

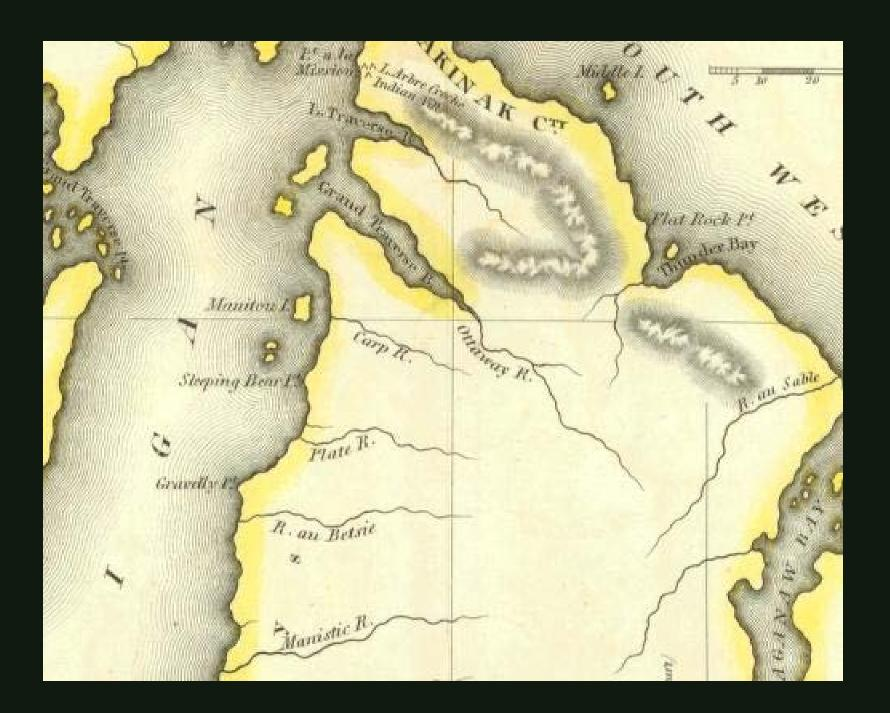


\$<mark>8- \$14</mark> Million Farm Bill

\$8-\$14 Million Partner Contributions




Tribal Stream and Michigan Fruitbelt Collaborative













GLBFHP - \$700K Other FWS Programs - \$4.3 Million

Every partner is engaged to do what they do best....

Thank you Fish & WL Service!



Thank You GL Basin Partnership!

